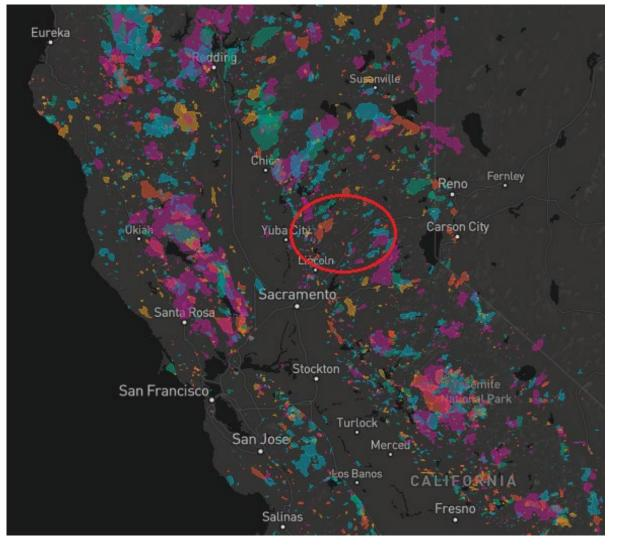
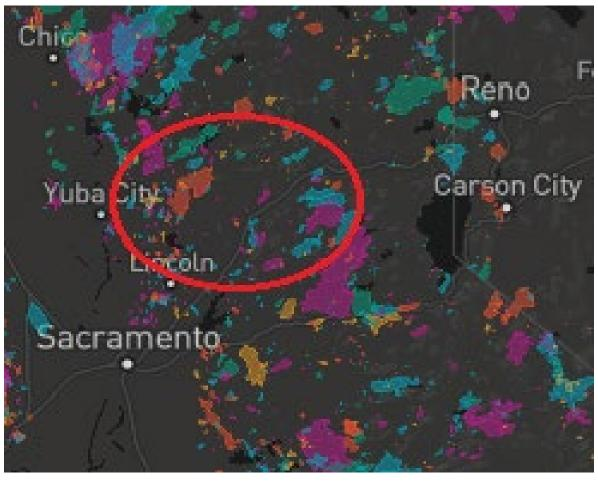


www.BearPARC.com

## CA Fire History map 1878-present Bear River area /Route 80 Corridor has not burned in 150 years





A closer view of Interstate 80 corridor to Yuba River

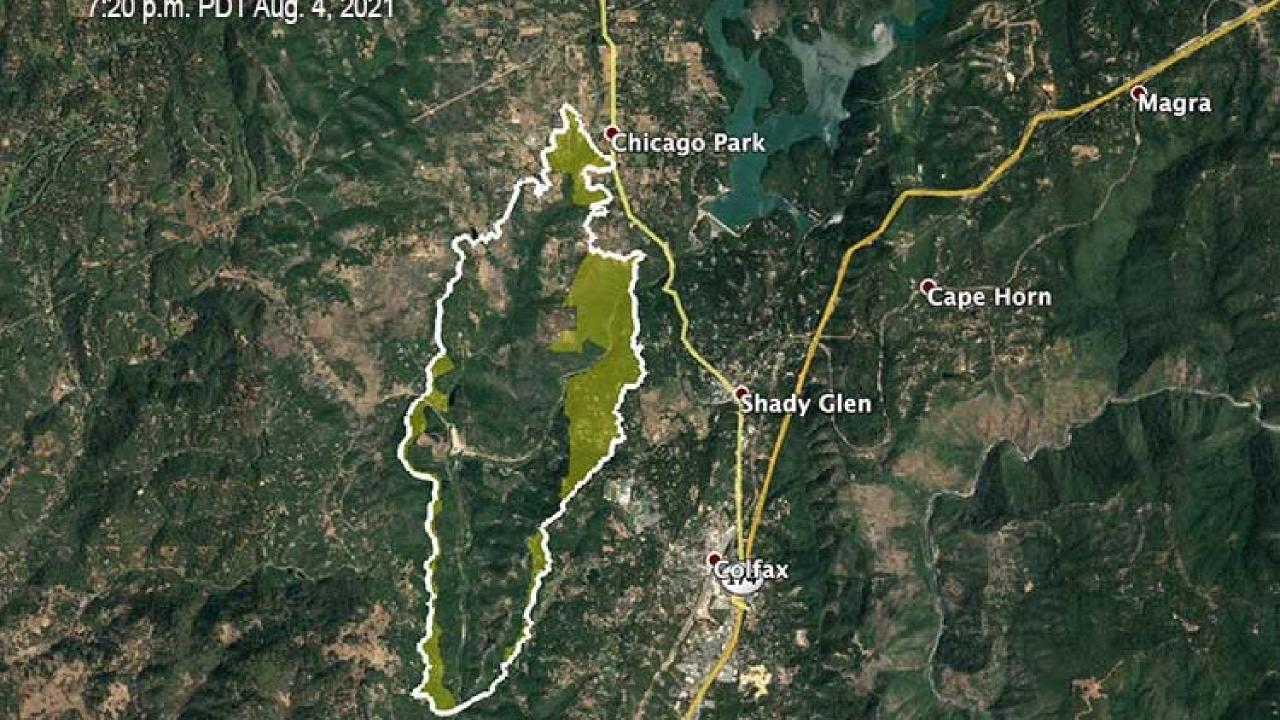
August 4. 2021 a puff of smoke seen from the patio, and 20 minutes later...the plume... and evacuation!














NID lands are now surplus—to what end?

Prescription: 7-mile fire ecosystem, managed with prescribed burning for native species, open space, recreation, etc.



A question of scale: best to practice what you preach, and think big. The small effort will not make it.







